Classification	ISaGRAF FAQ-	107					
Author	Chun Tsai	Version	1.0.0	Date	Feb. 2011	Page	1/6

How to do auto-time-synchronization and measure the local Longitude and Latitude by using the GPS-721 or I-87211W GPS I/O module in ISaGRAF PAC?

Download FAQ-107 Demo

The WP-8xx7, iP-8xx7, uPAC-7186EG and future ViewPAC-25W7 support I-87211W GPS I/O module to do time-synchronization and measure the local Longitude and Latitude since their driver version listed below. There is one another compact RS-485 remote GPS-721 module available, which supports the similar functions than I-87211W does but can only be connected by the PAC via RS-485 connection. (I-87211W can plug in ISaGRAF PAC's slot 0 to 7 or can be connected by PAC via RS-485 connection)

WP-8xx7/8xx6: since ver. 1.07 iP-8xx7: since ver. 1.03 uPAC-7186EG: since ver. 1.06 ViewPAC-25W7: since released.

XP-8xx7-CE6: since released

The following driver supports "GPS_721".

WP-8xx7/ 8xx6: since ver. 1.15 iP-8xx7: since ver. 1.06 uPAC-7186EG: since ver. 1.09 ViewPAC-25W7: since ver. 1.06

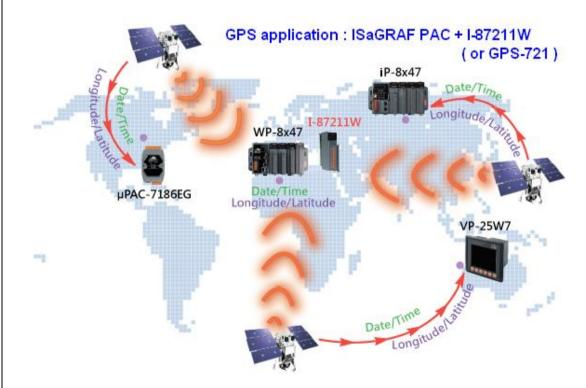
XP-8xx7-CE6: since released

I-87211W 與 GPS-721: http://www.icpdas.com/en/product/I-87211W

http://www.icpdas.com/en/product/GPS-721

New released PAC driver:

http://www.icpdas.com/en/download/show.php?num=368&nation=US&kind1=&model=&kw=ISaGRAF This document: http://www.icpdas.com/en/faq/index.php?kind=280#751 >FAQ-107



I-87211W GPS module developed by ICP DAS can search up to 8 satellites to get the global UTC time and local Longitude and Latitude. The WP-8xx7, iP-8xx7, uPAC-7186EG and ViewPAC-25W7 PAC can connect

ICP DAS Co., Ltd. Technical Document

Classification	ISaGRAF FAQ-	107					
Author	Chun Tsai	Version	1.0.0	Date	Feb. 2011	Page	2/ 6

one I-87211W to do auto-time-synchronization and measure the local Longitude and Latitude. In theory, one satellite found by I-87211W can get the correct UTC time, while getting correct Longitude and Latitude require at least 3 satellites found. The ISaGRAF PAC can convert the UTC time to the local time. If user enable the auto-time-synchronization function in the ISaGRAF program, the PAC will auto modify its RTC (Real-Time-Clock) to the correct local time when the controller's RTC date and time is different more than 2 seconds than the local time from satellites.

WP-8xx7, iP-8xx7 and ViewPAC-25W7 support one I-87211W plugged in their slot 0 to 7 (The VP-25W7 has only slot 0 to 2).

They also support I-87211W as RS-485 remote I/O module (this RS-485 remote I-87211W need the expansion base:RU-87P1/2/4/8 or I-87K4/5/8/9). There will be one another compact RS-485 remote GPS-721 module available in the future, which supports the similar functions than I-87211W (The GPS-721 doesn't need the expansion base).

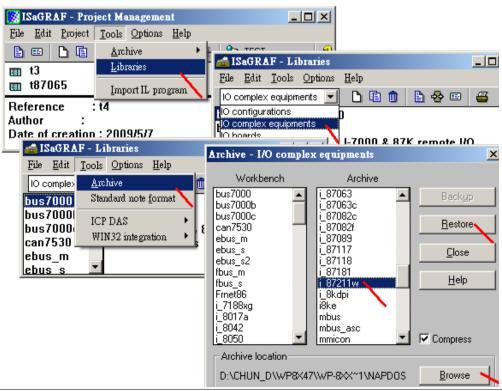
(http://www.icpdas.com/en/product/guide+Remote__I_O__Module__and__Unit+PAC__%EF%BC%86am p; Local I O Modules+I-8K I-87K Series (High Profile))

Note: One ISaGRAF PAC can connect only one I-87211W or GPS-721.

Please make sure the "i_87211w" c-function block and I/O complex-equipment are well installed in your PC/ ISaGRAF before programming I-87211W. Please visit the following web site to download them. They are inside the zip file. (File name is "i_87211w.fia" and "i_87211w.xia" and "gps_721.fia") http://www.icpdas.com/en/fag/index.php?kind=280#751 >FAQ-107

Then follow below steps to restore them to your PC/ ISaGRAF.

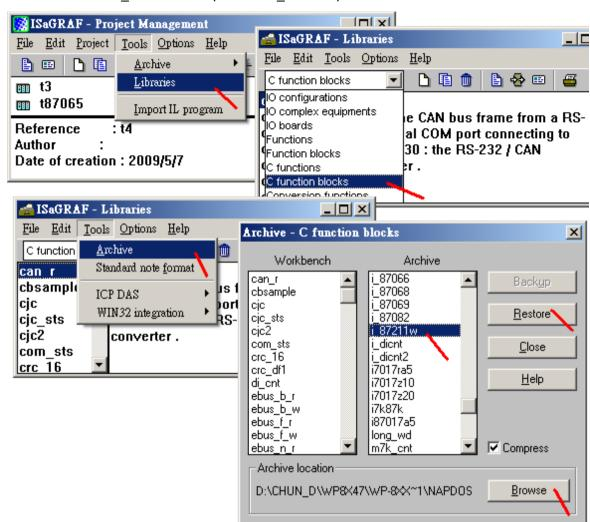
IO Complex-equipment - "I-87211w.xia"



ICP DAS Co., Ltd. Technical Document

Classification	ISaGRAF FAQ-	SaGRAF FAQ-107					
Author	Chun Tsai	Version	1.0.0	Date	Feb. 2011	Page	3/ 6

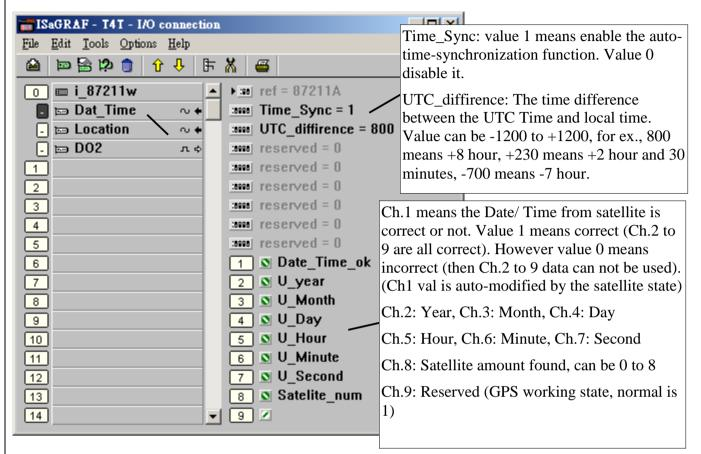
C-function block - "i 87211w.fia" (and "GPS 721.fia")

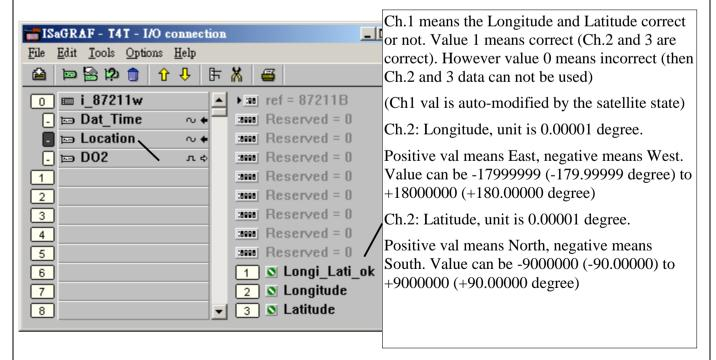


Please connect the IO complex-equipment "i_87211w" in the ISaGRAF IO connection window as below if using I-87211W in WP-8xx7/ iP-8xx7's slot $0 \sim 7$ or in VP-25W7's slot $0 \sim 2$.

Classification	ISaGRAF FAQ-	107					
Author	Chun Tsai	Version	1.0.0	Date	Feb. 2011	Page	4/ 6

All channels in the "Dat_Time" and "Location" are Integer input type, while are Boolean output type in the "DO2".





The "DO2" is two Boolean output channels in I-87211W modules.

ICP DAS Co., Ltd. Technical Document

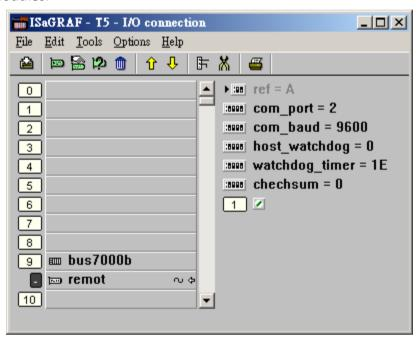
Classification	ISaGRAF FAQ-	107					
Author	Chun Tsai	Version	1.0.0	Date	Feb. 2011	Page	5/ 6

If I-87211W (or using GPS-721) is connected by the WP-8xx7, iP-8xx7, uPAC-7186EG or VP-25W7 PAC via RS-485, please run DCON utility (at least version 5.0.5, can be download at below web site, http://www.icpdas.com/en/product/guide+Software+Utility_Driver+DCON__Utility__Pro to do initial setting for I-87211W. Setting well its Addr and BaudRate and Checksum (Disable/ Enable, default is Disable).

Then connect the IO complex-equipment "bus7000b" in the ISaGRAF IO connection window.

(Please refer to the Chapter 6 of the ISaGRAF User's manual for using RS-485 remote I/O modules)

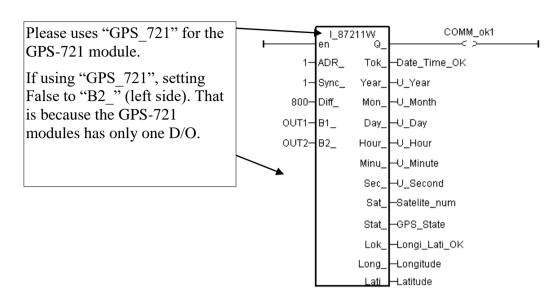
The following figure is using PAC's COM2, Baud Rate as 9600 bps, No checksum to connect remote I/O modules.



Then write a similar Ladder program as the next page to control the remote I-87211W (or GPS-721).

Classification	ISaGRAF FAQ-						
Author	Chun Tsai	Version	1.0.0	Date	Feb. 2011	Page	6/6

Writing one Ladder prgram as below to control remote I-87211W:



Parameters on left:

ADR_: Remote IO module's Addr. 1 ~ 255. (must be constant value)

Sync_: 1 means enable the auto-time-synchronization function, 0: disable it

(must be constant value)

Diff_: The time difference between the UTC Time and local time. Value can be -1200 to

+1200, for ex., 800 means +8 hour, +230 means +2 hour and 30 minutes,

-700 means -7 hour. (must be constant value)

B1_: Digital output Ch.1 (Internal Boolean)

B2: Digital output Ch.2 (Internal Boolean), Setting False if using "GPS 721"

Parameters on right: (Q is internal Boolean, others are all internal Integer)

Q: The communication state between the PAC and I-87211W, True: Ok, False: broken

Tok_: means the Date/ Time from satellite is correct or not. Value 1 means correct

(then Year_, Mon_, Day_, Hour_, Minu_, Sec_, Sat_, Stat_ are all correct). However value 0 means incorrect (then all the above data can not be used).

(Tok_ valus is auto-modified by the satellite state)

Year_: year, Mon_: month, Day_: day, Hour_: hour, Minu_: minute, Sec_: second

Sat_: Satellite amount found, can be 0 to 8

Stat: Reserved (GPS working state, normal is 1)

Lok_: means the Longitude and Latitude correct or not. Value 1 means correct (then Long_

and Lati_ are correct).

However value 0 means incorrect (then Long and Lati data can not be used)

(Lok value is auto-modified by the satellite state)

Long: Longitude, unit is 0.00001 degree. Positive val means East, negative means West.

Value can be -17999999 (-179.99999 degree) to +18000000 (+180.00000 degree)

Lati_: Latitude, unit is 0.00001 degree. Positive val means North, negative means South.

Value can be -9000000 (-90.00000) to +9000000 (+90.00000 degree)